

# VIRGINIA MINERAL LOCALITY INDEX

D. Allen Penick, Jr.

This Virginia mineral locality index is intended to list the best known and most significant mineral occurrences in the State. In line with a project begun by the Colorado Friends of Mineralogy in 1976, the list is intended to assist amateur mineral collectors as well as professional mineralogists and economic geologists. The eventual goal of this project is to develop a mineral locality index for each state followed by a world-wide locality index

The localities are listed by county, followed by a listing of the most prominent minerals. Additional information, such as fee localities and areas which are known to be closed to collecting, is shown by identification letters at the beginning of the report.

Unlike a field guide, the index is not intended to give exact directions to the locality. For convenience, the name of the nearest town or prominent geographic feature is given. It should be stressed that almost all localities listed in the index are located on private property, and permission from the landowner must be granted before entering the property.

The major source of information in this Virginia index was *Minerals of Virginia* (1970) by R. V. Dietrich. Although many sources were used, only those references used repeatedly are in the list of references at the end of the index.

Some of the famous localities in Virginia, such

Updated from Rocks and Minerals, Vol. 60, No. 4, July-August, 1985

as the Rutherford pegmatite in Amelia County and the Lynch Station locality (turquoise crystals) in Campbell County, are now closed to collectors. However, landowners change from time to time, and someday properites like these may be reopened. Current information on fee collecting sites can be obtained by contacting the Division of Mineral Resources, P.O. Box 3667, Charlottesville, Virginia 22903.

It is hoped that most of the well-known mineral localities in Virginia have been listed in this index. The writer welcomes any suggestions as to additions or deletions of localities which have been listed in the index. The data given in this report will certainly be revised and expanded as more information is forthcoming.


> (f) = fee locality (c) = currently closed to collecting

#### **ALBEMARLE COUNTY**

Alberene soapstone quarry—Alberene actinolite-tremolite, apatite, ferroan dolomite, erythrite, galena, ilmenite, magnetite, talc Briar Fork—near Schuyler (excavation on Rt. 6) goethite pseudomorphs after pyrite Esmont slate quarry—Esmont dolomite\_limonite\_pseudomorphs\_after

dolomite. limonite pseudomorphs after pyrite, siderite

Faber lead mine—near Faber cerussite, chalcopyrite, fluorite, argentiferous galena, sphalerite, pyromorphite



Crystals of goethite pseudomorphs after pyrite; largest, 1 inch across; found near Briar Fork, Albemarle County (photograph by T. M. Gathright, II; W. F. Giannini specimen).

Martin Marietta quarry—near Charlottesville epidote, muscovite crystals, pyrite, quartz

Old Dominion soapstone quarry—near Old Dominion

actinolite-tremolite, apatite, chalcopyrite, chlorite, cobaltite, dolomite, erythrite, galena, ilmenite, magnesite, magnetite, pyrite, talc

Stony Point mine—near Charlottesville chalcopyrite, cuprite, goethite, malachite, siderite

## ALLEGHANY COUNTY

Peters Mountain—(roadcut outcrops) near Jordan mines

barite, hematite (botryoidal and stalactitic), hematite incrustation pseudomorphs after barite

#### AMELIA COUNTY

Beryl pegmatite mine (f)—near Amelia beryl, muscovite (rum colored), quartz Champion and Jefferson pegmatitie mines near Amelia

cleavelandite, columbite-tantalite, orthoclase, perthite, pyrochlore, rhabdophane, tourmaline

Ligon No. 1 pegmatite prospect (f)—near Chula albite, beryl, muscovite crystals, quartz (rose), tourmaline

Morefield pegmatite mine (f)—near Amelia beryl, cleavelandite, columbite-tantalite, microcline (amazonite), microlite, monazite, muscovite, phenakite, spessartine, topaz, zircon Rutherford pegmatite mines (c)—near Amelia allanite, apatite, bavenite, bertrandite, beryl, cassiterite, cleavelandite, columbite-tantalite, fergusonite, fluorite, helvite, microcline (var. amazonite), microlite, monazite, muscovite, phenakite, rutile, spessartine, topaz, tourmaline, triplite

**Trueheart pegmatite mine** (f)—near Amelia beryl (var. aquamarine), microcline crystals, muscovite crystals, tourmaline

## AMHERST COUNTY

Buck Mountain mine—near Forks of Buffalo arsenopyrite, fluroite, gold, scorodite, silver

Burley farm prospect (pegmatite)—near Amherst

cerianite, perrierite, rhabdophane, zircon

Christian tract mine (copper)—near Sweet Briar actinolite-tremolite, bornite, chalcopyrite, chlorite group minerals, chrysocolla, ferroan dolomite, malachite

**Dominion Stone Plant quarry**—near Piney River albite, apatite, chalcopyrite, clinozoisite, galena, garnet, sphalerite, sphene, zoisite


Little Friar Mountain pegmatite prospect—near Massies Mill

allanite, fergusonite (sipylite), zircon

Lynchburg Reservoir pegmatite prospect—Old Bunker Trail near Buena Vista

allanite, bastnaesite, cerianite, monazite, zircon Schaars farm (f)—near Amherst

amethyst



Cleavelandite from Amelia County; largest dimension approximately 12 inches; photograph courtesy of the Smithsonian Institution.

### VIRGINIA MINERALS

Snowden site—near Snowden (Route 130 along James River) amethyst

No: 1

#### APPOMATTOX COUNTY

- Enterprise mines (manganese)-near Beckham cryptomelane (gem quality), manganite, quartz crystals
- Appomattox Lime Co. guarry—near Bent Creek bornite, calcite, chalcopyrite, dolomite, pyrite, sphalerite

## AUGUSTA COUNTY

Belmont limestone quarry-Staunton calcite crystals (some with pyrite inclusions) Crimora mine (manganese)—near Waynesboro cryptomelane, psilomelane, pyrolusite

Simons limestone quarry (Valley stone quarry)-Staunton

aragonite, barite, calcite crystals, onyx


Franks Mill quarry-near Staunton calcite crystals

Gay quarry-near Craigsville

calcite, crinoids (pink), dolomite, quartz crystals (smoky and clear)

Spottswood bauxite district (includes Allen, Harris, and Lightner mines. Lott prospect, Berry and Yago farm prospect)-near Spottswood

boehmite, diaspore, gibbsite, kaolinitic clay



Calcite scalenohedron topped by calcite rhombohedron with mutual c axis; one inch long; Belmont Rock Company quarry, Augusta County (photograph by W. C. Sherwood).

Staunton lime guary (Old State guarry)—Near Staunton

calcite crystals (rarely with inclusions of manganese minerals)

## **BATH COUNTY**

#### Chestnut Ridge (f)-near Deerfield

quartz crystals (rarely with ruby sphalerite inclusions)

#### **BEDFORD COUNTY**

Mitchell pegmatite mine-near Otter Hill

almandine, biotite, columbite-tantalite, muscovite, oligoclase (moonstone), perthite, quartz, samarskite

Nance pegmatite mine (Big Harris)-near Moneta

albite, columbite-tantalite, microcline, muscovite, orthoclase, perthite, quartz

Seaboard Feldspar mine-near Moneta microcline (some extremely large crystals), muscovite, pyrite, spessartine, zoisite (thulite)

Wheatly pegmatite mine (Big Hicks)-near Moneta

albite, columbite-tantalite, fergusonite muscovite, orthoclase, perthite, quartz (blue), zoisite (thulite)

Young feldspar mine-near Moneta albite, garnet, muscovite crystals, orthoclase, perthite, zoisite

#### BOTETOURT COUNTY

James River Hydrate quarries—(two sites) near Buchanan

aragonite, barite, calcite, opaline silica

### BUCKINGHAM COUNTY

Anaconda mine (Eldredge Mill)—near Dillwyn azurite, bornite, chalcopyrite, epidote, hornblende, malachite, magnetite, pyrite, quartz

Morrow gold mine (placer) (c)-near Sprouses Corner


placer gold

New Canton mines (includes Hudgins, Johnson, Margaret, and McKenna mines)--near New Canton

chalcopyrite, gahnite, galena, gold, pyrite, pyrrhotite, silver, sphalerite

Slate River site-roadcuts near Buckingham Court House

chalcopyrite, covellite, pyrite



Columbite-tantalite crystal; 1½ by 1 by ¾ inch; Mitchell mine, Bedford County. Photograph by G. K. McCauley; John Tweedy specimen.

Tourmaline site (float)—near Andersonville tourmaline (schorl) crystals in quartz
Willis Mountain Kyanite mine (includes East Ridge operation)—near Sprouses Corner apatite, crandallite-florencite, hematite, kyanite, lazulite, limonite (iridescent), muscovite,

#### **CAMPBELL COUNTY**

Bennett farm-near Red House

amethyst crystals

**Bishop mine** (c)—near Lynch Station

pyrite, rutile, tourmaline, trolleite

turquoise crystals (on quartz and schist), minor pseudomalachite

Colbert Elder property (weathered saprolite) near Brookneal

amethyst crystals

Hewitt mine-near Evington barite

Old Woman Creek site (intersection with Staunton River)—near Motley

pseudomorphs of paragonite and kyanite after and alusite

Route 43 roadcut—Leesville

chromian muscovite, magnetite, monazite, tourmaline (schorl)

## **CAROLINE COUNTY**

Last Mile pegmatite mine—near Ladysmith beryl (green), garnet, tourmaline

## **CARROLL COUNTY**

Gossan Howard mine—near Galax apatite, chalcopyrite, pyrite, pyrrhotite, rutile, selenite, siderite, vivianite

Iron Ridge mine (includes Chestnut Yard, Gossan, Great Outburst mines)—Gossan Lead district near Fries

actinolite, biotite, epidote, hematite (specular), magnetite, pyrite, pyrrhotite, rutile, spessartine

Pipers Gap—near Galax hornblende, serpentine, talc

Robinson farm—near Woodlawn ilmenite, kyanite, rutile

#### **CHARLOTTE COUNTY**

Crews No. 1 pegmatite—near Cullen beryl (aquamarine, green, yellow), spessartine,

tourmaline Donald Plantation—near Charlotte Court House amethyst

#### **CHESTERFIELD COUNTY**

Dale quarry—near Chester apatite, beryl (some gem quality), garnet, microcline, molybdenite



A beryl crystal, weighing approximately 300 pounds, is currently on display at the Division office in Charlottesville (photograph by Howard Freeland).

Vol:33

## VIRGINIA MINERALS

## **CULPEPER COUNTY**

Culpeper mine—near Richardsville gold-bearing pyrite Quarry (abandoned) on Rapidan River—near Rapidan hyalite (opal), prehnite, stilbite

Virginia Granite Co. quarry—near Rapidan chromian dravite

## FAIRFAX COUNTY

- Fairfax quarry—near Centreville actinolite (byssolite), apophyllite, babingtonite, chabazite, chlorapatite, datolite, epidote, laumontite, natrolite, okenite, prehnite, quartz, stilbite, thaumasite, wurtzite
- Theodora Copper mine—near Herndon azurite, chrysocolla, epidote, libethenite, malachite

#### FAUQUIER COUNTY

Franklin mine (Deep Run)—near Morrisville gold

## FLOYD COUNTY

Laurel Fork site—near Laurel Fork quartz crystals (some over 100 pounds) Moles farm—near Willis quartz crystals Webbs Mill—near Floyd rutile

## FLUVANNA COUNTY

Kidds Store (f)—near Central Plain jasper, rhodonite, pyrolusite

#### FRANKLIN COUNTY


Simms (Center Ridge)—near Sydnorsville beryl (some gem quality), muscovite, tourmaline

#### FREDERICK COUNTY

Glass Sand Corporation quarry—near Gore crandallite, wavellite Mineral Ridge—near Lebanon Church manganese minerals, wavellite Rosenberger and Stodler limestone quarries near Hayfield anhydrite, celestite, gypsum

#### **GOOCHLAND COUNTY**

Moss gold mine (c)-near Tabscott



Prehnite; stalactite 4 cm; Fairfax quarry, Fairfax County. John Medici specimen and photograph.

chalcopyrite, galena, gold, marcasite, pyrite, pyromorphite, sphalerite, tetradymite, vanadinite **Nuchols farm prospects**—near Centerville ilmenite, rutile

#### **GRAYSON COUNTY**

John Gentry property—old Greek Post Office near Independence

staurolite (red-brown twinned crystals)

Hampton mine—New River at Hampton Ford garnet, kyanite, staurolite (some clear yellow), tourmaline

Iron Ridge mine—(Gossan Lead) near Fries epidote, hematite (specular), hornblende, magnetite, pyrite, pyrrhotite, rutile, spessartine

Nuckols prospect—near Galax kyanite

## **GREEN COUNTY**

**Hightop mine**—near Stanardsville bornite, chalcopyrite, copper (native), cuprite, malachite

#### HALIFAX COUNTY

High Hill mine—near Virgilina bornite, chalcocite, chalcopyrite, malachite Pontiac mine—near Virgilina azurite, bornite, calcite, chalcopyrite, chlorite, covellite, cuprite, epidote, malachite, quartz Wall mine—near Virgilina

bornite, calcite, chalcocite, chlorite, epidote, mal-

## HANOVER COUNTY

- Feldspar Corporation quarry—near Montpelier amphibole, andesine, garnet, ilmenite, orthopyroxene, prehnite, quartz (blue), rutile
- Harris pegmatite mine (c)—near Hewlett almandine, kyanite, muscovite, orthoclase (moonstone), rutile

### HENRY COUNTY


**Ridgeway pegmatite mines (includes DeShajo, Eanes No. 2, Garrett, and Coleman mines)**—near Ridgeway

- epidote, garnet, hornblende, ilmenite, magnetite, microcline, muscovite, rutile, sphene, tourmaline, zircon
- Route 57 site (roadcut)-near Bassett

staurolite (some are pseudomorphs of sericite after staurolite)

Smith River site—near Axton

pseudomorphs of sericite after staurolite



Apophyllite on prehnite; crystal 3½ cm across; Chantilly quarry, Loudoun County. John Medici specimen and photograph.

## HIGHLAND COUNTY

Route 609 (roadcut)—near Williamsville concretion in shale with barite, pyrite, and other minerals

#### LOUDOUN COUNTY

Bull Run quarry-near Conklin

actinolite-tremolite, apophyllite, calcite, chabazite, chlorapatite, datolite, gyrolite, laumontite, pectolite, prehnite, sphalerite, sphene

Chantilly quarry—near Chantilly

apatite, apophyllite, augite, chabazite, prehnite, stilbite

Goose Creek quarry (Arlington quarry)—near Belmont Station

augite, apophyllite, datolite, diopside, goosecreekite, hornblende, laumontite, loudounite, thomsonite

#### LOUISA COUNTY

Allah Copper mine (Valcooper)—near Mineral chalcopyrite, galena, gold, magnetite, pyrite, silver, sphalerite

Arminius mine—near Mineral chalcopyrite, galena, gold, magnetite, pyrite, pyrrhotite, scheelite, silver, sphalerite

alamandine, chalcopyrite, copper (native), gahnite, hornblende, magnetite, pyrite, pyrrhotite, sphalerite, tremolite, tourmaline (schorl)

#### MADISON COUNTY

Dark Hollow mine (c) (Blue Ridge Copper Company)—near Fishers Gap

azurite, chalcopyrite, copper (native), cuprite, epidote, malachite, serpentine

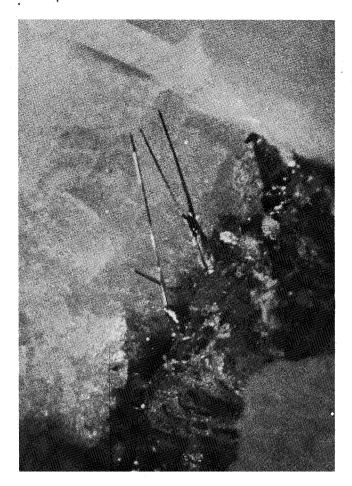
Rose River unakite area—near Syria epidote, orthoclase, quartz

#### **MECKLENBURG COUNTY**

Hamme tungsten district (includes Burwell, Kimball, Taylor prospect)—near Clarksville chalcopyrite, fluorite, galena, huebnerite, rhodochrosite, scheelite, sphalerite, tetrahedrite

#### **NELSON COUNTY**.

American Rutile quarry—near Roseland anatase, apatite, augite, chalcopyrite, epidote,



Millerite on chalcopyrite; largest crystal, 1.75 mm; Soapstone quarry, Nelson County. Photograph T. M. Gathright, II; Virginia Division of Mineral Resources specimen.

garnet, ilmenite, orthopyroxene, quartz (blue), rutile, sphene, zoisite

Allen Copper mine—near Wintergreen chalcopyrite, malachite

J. S. Saunders farm (c)—near Lowesville amethyst

Roadcut (intersection routes 655 and 724)—near Roseland

blue quartz

- No. 1

Schuyler area soapstone quarries—near Schuyler

actinolite, apatite, calcite, chalcopyrite, chlorite, dolomite, galena, ilmenite, magnetite, millerite, pyrite, serpentine, talc

## **PAGE COUNTY**

Fishers Gap unakite locality—near Stanley epidote, orthoclase, quartz (rarely apatite, chlorite, zircon) Hawkbill Creek area—near Ida epidote, jasper Ida mine (Virginia Consolidated Copper Company)—near Ida azurite, copper (native), cuprite, epidote, jasper, malachite

## PATRICK COUNTY

Bull Mountain site—near Stuart andalusite, corundum, kyanite, margarite Fairy Stone State Park—near Philpott staurolite (most are sericite pseudomorphs after staurolite)

Marble quarry (unnamed)—near Woolwine garnet, sphene, tourmaline

#### PITTSYLVANIA COUNTY


Axton pegmatite district (includes Dalton, Tyler, Vicama, Will Rogers mines)—near Axton beryl, feldspar minerals, garnet, kyanite, quartz (smoky), tourmaline

Emery prospect—near Whittles corundum, magnetite, spinel

Pittsylvania Wayside—near Altavista beryl, columbite-tantalite, garnet, muscovite, orthoclase, zircon

## **POWHATAN COUNTY**

Herbb No. 2 pegmatite mine (f)—near Flat Rock albite, amazonite, beryl, cassiterite, columbitetantalite, monazite, muscovite, spessartine, topaz, wodginite



Topaz crystal (gem quality); 10.9 by 3.5 inches (8.9 pounds); Herbb Number 2 pegmatite, Powhatan County. Howard Freeland photograph; Peter McCrery specimen.

White Peak pegmatite mines (numbers 1, 2, 3, & 4)—near Flat Rock albite, biotite crystals, columbite-tantalite, euxenite, muscovite, pyrochlore, samarskite

#### **PRINCE EDWARD COUNTY**

Baker Mountain kyanite mine—(partially reclaimed) near Madisonville chromian muscovite (fuchsite), garnet, hematite, kyanite, pyrite, rutile Smith farm (c)—near Rice amethyst crystals

## **PRINCE GEORGE COUNTY**

James River stie—near Hopewell gypsum (selenite), jarosite

## **PRINCE WILLIAM COUNTY**

- Gainesville quarry—near Gainesville actinolite, apatite, apophyllite, bornite, chalcopyrite, laumontite, magnetite, prehnite
- Manassas quarry—near Manassas actinolite, apatite, apophyllite, bornite, chabazite, chalcopyrite, datolite

#### **ROANOKE COUNTY**

Catawba Mountain prospect—near Salem barite, quartz crystals

Shepherds pegmatite prospect—near Starkey allanite, anatase pseudomorphs after sphene, epidote, zircon

## **ROCKBRIDGE COUNTY**

Bargers limestone quarry—Lexington


barite, calcite, fluorite, pyrite, quartz crystals Irish Creek tin mines (Cash mine)—near Montebello

aikenite, arsenopyrite, beryl, cassiterite, chalcopyrite, fluorite, galenobismutite, gold, phenakite, pyrite, scheelite, scorodite, sericite, siderite, silver, wolframite

Long Jack quarry—near Glasgow barite, calcite, chalcopyrite, dolomite, fluorite, malachite, marcasite, palygorskite, pyrite

Route 56 unakite quarry—near Vesuvius epidote, orthoclase, quartz (rarely apatite, chlorite, magnetite, pumpellyite)

Vesuvius iron—manganese district (includes Dixie, Kelly Bank, Midvale and South River mines)—near Vesuvius



Pyrite crystal showing cube and striated octahedral faces in limestone matrix; crystal, 1.5 inches; Bargers quarry, Rockbridge County. T. M. Gathright, II photograph; D. Allen Penick, Jr., specimen.

cacoxenite, churchite (weinschenkite), cryptomelane, goethite, hematite, kidwellite, manganite, psilomelane, pyrolusite, rockbridgeite, strengite, turquoise, variscite, wavellite

#### **ROCKINGHAM COUNTY**

Betts quarry-Harrisonburg

calcite, dolomite, fluorite, native sulfur

Bowers-Campbell mine—near Timberville dolomite, galena, greenockite, pyrite, smithsonite, sphalerite

Fulks Run (roadcuts)—near Fulks Run celesite

Gordon mine—near Timberville dolomite, galena, pyrite, sphalerite

Route 259—Shenandoah River site—near Brocks Gap

large quartz crystals (float)

Timberville mine (Weatherholtz)—near Timberville

barite, dolomite, galena, greenockite, smithsonite, sphalerite

## SHENANDOAH COUNTY

Powells Fort manganese mine-near Woodstock manganite, pyrolusite

#### **SMYTH COUNTY**

Henderlite mine—near Marion barite, calcite, chalcopyrite, fluorite, malachite, pyrite

#### VIRGINIA MINERALS

Locust Cove mine—near Saltville anhydrite, gypsum Porterfield quarry Rich Valley quartz crystals (some scepter type)

### SPOTSYLVANIA COUNTY

Edenton pegmatite mine—near Brokenburg cleavelandite, columbite-tantalite, microcline, quartz (smoky), tourmaline (dravite)

#### WARREN COUNTY

Runyon agate mine—near Bentonville plume agate (quartz and manganese oxide)

## WASHINGTON COUNTY

Hayters Gap site (roadcuts)—near Hayters Gap pyritized ammonoids North Fork Holston River—near Hayters Gap calcite, celestite

## WISE COUNTY

Belton quarry—near East Stone Gap celestite, calcian strontianite
East Stone Gap quarry—near East Stone Gap calcite, celestite, calcian strontianite


#### WYTHE COUNTY

New Jersey Zinc mine (c)—near Austinville anhydrite, calcite, fluorite, galena, hemimorphite, pyrite, smithsonite, sphalerite


## CITIES

- City of Fredericksburg (along Hazel Run) alunogen, jarosite, cobaltian pickeringite, tridymite after wood
- City of Richmond diamond (23¾ carat Dewey diamond found in 1855), vivianite


City of Virginia Beach (c) clam geodes with calcite crystals



Vivianite from Richmond; greatest dimension approximately 7 inches; photograph courtesy of the Smithsonian Institution.



Celesite; 0.8 inch in length; East Stone Gap quarry, Wise County. T. M. Gathright, II, photograph; D. Allen Penick specimen.



Diamond (Dewey Diamond); 23<sup>3</sup>/<sub>4</sub> carats; found in Richmond (area onced named Manchester) in 1855. Largest diamond found in the U.S. until 1884. Photograph courtesy of Smithsonian Institution.

9

#### ACKNOWLEDGMENTS

An early draft of this paper was reviewed by several persons; their assistance is greatly appreciated. They include: Howard R. Freeland, William F. Giannini, Richard S. Mitchell, Palmer C. Sweet, and Frances Villemagne.

#### REFERENCES

- Bernstien, L. R., 1980, Minerals of Washington, D. C. area: Maryland Geological Survey, Educational Series No. 5.
- Brown, W. R., 1962, Mica and feldspar deposits of Virginia: Virginia Division of Mineral Resources Mineral Resources Report 3.
- Dietrich, R. V., 1970, Minerals of Virginia: VPI Research Division Bull. 47, Blacksburg, Virginia.
- Laney, F. B., 1917, The geology and ore deposits of the Virgilina District of Virginia and North Carolina: Virginia Geological Survey Bull. 14.
- Luttrell, G. W., 1966, Base and precious metal and related ore deposits of Virginia: Virginia Mineral Resources Report 7.
- Stose, A. J., and Stose, G. W., 1957, Geology and mineral resources of the Gossan Lead District and adjacent areas in Virginia: Virginia Division of Mineral Resources Bull. 72.
- Sweet, P. C., 1980, Gold in Virginia. Virginia Division of Mineral Resources Publication 19.
- Zeitner, J. C., 1968, Appalachian mineral and gem trails: San Diego, Lapidary Journal.

## **NEW PUBLICATIONS**

#### PUBLICATION 62

Minerals for Virginia by Harry W. Webb and John P. Moore; 36 p., 1985.

\$3.00

#### **PUBLICATION 63**

#### (In Progress)

#### **PUBLICATION 64**

Geology of the Ashland Quadrangle, Virginia by Robert E. Weems; 1:24,000-scale color map with text, one sheet, 1986.

\$9.00

## **PUBLICATION 65**

Geology of the Norton Quadrangle, Virginia by Jack E. Nolde, James A. Lovett, William W. Whitlock, and Ralph L. Miller; 1:24,000-scale, color map, with text and stratigraphic section, one sheet, 1986.

\$9.00

### **PUBLICATION 66**

#### PART 1

Interpretive Seismic Profile Along Interstate I-64 in Central Virginia from the Valley and Ridge to the Coastal Plain by Leonard D. Harris, Wallace deWitt, Jr., and Kenneth C. Bayer; single two-color sheet modified from U.S. Geological Survey Chart OC-123, 1986.

\$5.00

#### PART 2

#### (In Progress)

#### PUBLICATION 67

High-silica Resources in Alleghany, Botetourt, Craig, and Roanoke Counties, Virginia by Palmer C. Sweet and Gerald P. Wilkes; 22 p., 1986.

#### \$3.00

#### PUBLICATION 68

Clay-material Samples Collected 1981-1984 by Palmer C. Sweet; 107 p., 1986.

\$5.00

## **PUBLICATION 69**

Geologic Map of Giles County, Virginia by A.P. Schultz, C.B. Stanley, T.M. Gathright, II, E.K. Rader, M.J. Bartholomew, S.E. Lewis, and N.H. Evans; 1:50,000-scale color map, one sheet, 1986. \$12.00

#### PUBLICATION 70

Selected Slope Categories and Karst Features Map of Giles County, Virginia by Elizabeth V. Miller and David A. Hubbard, Jr.; 1:50,000scale, two-color map, one sheet, 1986.

\$2.50

## MINERAL UPDATE

## BRUCITE FROM HIGHLAND COUNTY, VIRGINIA

William F. Giannini, Richard S. Mitchell,<sup>1</sup> and Robert W. Mann<sup>1</sup>

Brucite, a magnesium hydroxide mineral, has recently been found as an important consitituent in a contact metamorphic marble in Highland County. This brucite marble occurs as a zone in dolomite in the Beekmantown Group of Lower Ordovician age near the top center of the southeastern wall in an abandoned quarry. The old quarry is located 2.5 miles northeast of Hightown on the southeastern side of Route 640 (Figure) and was formerly operated by the State of Virginia for road stone. The contact metamorphic zone, which is visible approximately 30 feet along bedding, is approximately 5 feet thick below its contact with a porphyritic andestie dike of Middle Eocene age (Fullgar and Bottino, 1969; Rader, Gathright, II, and Marr, Jr., 1986; and Rader and Griffin, 1960). The resulting marble zone contains an intimate mixture of calcite, brucite, and minor serpentine. Dislodged blocks of the brucite marble to 2 feet across have been found on the quarry floor directly below the outcrop. The weathered surfaces of most blocks are mottled dark gray to black with white; however, fresh exposures exhibit a stark white, cryptocrystalline marble, often with zones of pale blue, green, yellow, or purple.

A quantitative X-ray diffraction study was made of specimens from the deposit, and it was determined that the typical marble contains 17 percent brucite and 83 percent calcite by weight. In rock nomemclature brucite marble, in which calcite is greater than brucite, is traditionally named predazzite. Those marbles known to have calcite nearly equal to brucite are named pencatite. In the ideal contact metamorphic environment, the original sedimentary dolomite rock  $(CaMg(CO_3)_2)$  decomposes to form calcite  $(CaCO_3)$  and periclase (MgO). However, with the presence of water, brucite  $(Mg(OH)_{0})$  is often formed instead of periclase. No periclase was observed here. Although there are numerous igneous intrusions in the area, other occurrences of brucite marble are not known in Highland County. If they exist, they will probably be limited to zones bordering intrusions into the Beekmantown Group carbonates since these are the

<sup>1</sup>Department of Environmental Sciences, University of Virginia, Charlottesville, Virginia only rocks containing significant dolomite beds within the intrusive provenance.

The mineral brucite, containing 69 percent magnesium oxide, can be used as a source of magnesium metal or magnesium compounds. Kramer (1986) notes that 54 percent of the metal consumed in the United states in 1985 was for the manufacture of aluminum-base alloys while almost 80 percent of the compounds was for the production of basic refractories used in high temperature metallurgical furnaces.

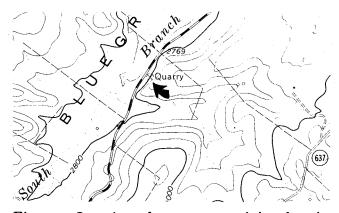


Figure. Location of quarry containing brucite marble, Highland County, 2.5 miles northeast of Hightown and Route 250 (Monterey 7.5-minute topographic map).

#### REFERENCES

- Fullager, P. D. and Bottino, M. L., 1969, Tertiary felsite intrusions in the Valley and Ridge provinces, Virginia: Geol. Soc. of America Bulletin, vol. 80, p. 1853-1858.
- Kramer, D., 1986, Magnesium and magnesium compounds: U.S. Bureau of Mines Mineral Commodity Summaries 1986, p. 94-97.
- Rader, E. K., Gathright, T. M., II, and Marr, J. D., Jr., 1986, Trimble Knob basalt diatreme and associated dikes, Highland County, Virginia: Southeastern Section Geol. Society of America Centennial Field Guide, vol. 6, p. 97-100.
- Rader, E. K. and Griffin, V. S., 1960, A petrographic study of some dikes in a quarry in Bluegrass Valley, Highland County, Virginia (Abstract): Virginia Jour. Sci., vol. 11, no. 4, p. 213.

Postmaster: Send address corrections to — Virginia Division of Mineral Resources Box 3667 Charlottesville, VA 22903 Virginia Minerals Second-class postage paid at: Charlottesville, Virginia ISSN 0042-6652

# SCHEDULED MEETINGS

- May 1-3 National Association of Geology Teachers Eastern Section annual meeting and field trips in Stone Ridge, New York (Lawrence R. Matson, Department of Geology, Ulster County Community College, Stone Ridge, NY 12484 (914) 687-7621 ext. 371).
- May 11-14 Geology of the Early Mesozoic Basins of Eastern North America, Reston, Virginia (Jean Flynt, 926a National Center, U.S.G.S., Reston, Virginia).
- May 21 and 22 Geology Section meeting of the Virginia Academy of Science at ODU in Norfolk. In addition to the regular meeting and presentations, a symposium on applied geology (environmental and engineering) will be held. (Jack Nolde, Virginia Division of Mineral Resources, P.O. Box 144, Abingdon, VA 24210 (703) 628-3940).
- October 7 and 8 Virginia Solid Waste Management Association meeting in Roanoke (Ms. Lynn McKinney telephone (703) 783-5103)

Virginia Minerals, Vol. 33, No. 1, February 1987

## MINERAL RESOURCE VIDEOS

Two videotapes about the variety and importance of Virginia's mineral resources are now available for free loan to organizations from the Charlottesville based Division of Mineral Resources, Virginia Department of Mines, Minerals and Energy. A twenty-minute video "We Need Virginia Minerals" is made available by the Virginia Aggregates Association and an hour video produced by WHRO-TV is entitled "Mineral Resources".

These one-half-inch videotapes provide information about the uses and locations of Virginia's mineral resources. Visits to extractive industries show how useful materials are obtained at LeSeur Richmond Slate Corp., Luck Stone Corp. (crushed stone), Kyanite Mining Corp. and Lone Star Cement, Inc. (sand and gravel). "Mineral Resources" presents Palmer Sweet of the Division staff describing the variety of the State's mineral, oil and gas, and coal resources, with illustrative graphs, charts, and slides. "We Need Virginia Minerals" is an innovative presentation about Thomas Jefferson's reactions to today's uses of mineral resources.

Both videos can be obtained on request for free loan to civic, service, and eductional organizations from the Division of Mineral Resources, P.O. Box 3667, Charlottesville, VA 22903.